Employment Survey 2016

Haverfordwest and Merlins Bridge Area Maps



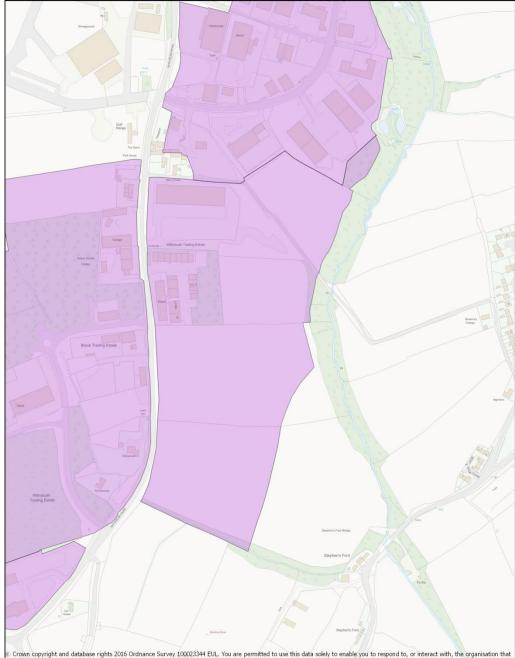


Withybush East of Business Park - EMP 040 00004

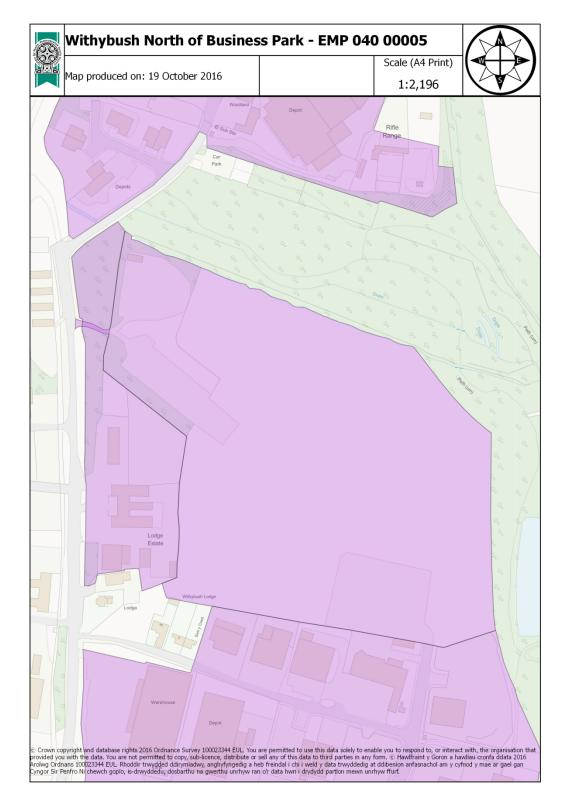
Map produced on: 19 October 2016

Scale (A4 Print) 1:4,811





© Crown copyright and database rights 2016 Ordnance Survey 100023344 EUL. You are permitted to use this data solely to enable you to respond to, or interact with, the organisation that provided you with the data. You are not permitted to copy, sub-licence, distribute or sell any of this data to third parties in any form. © Hawlfraint y Goron a hawliau cronfa ddata 2016 Arobwg Ordnans 100023344 EUL. Rhoddir truwydded ddirymiadwy, anghyfyngedig a heb freindal i chi i weld y data trwyddedig at ddibenion anfasnachol am y cyfnod y mae ar gael gan Cyngor Sir Penfro Ni chewch gopio, is-drwyddedu, dosbarthu na gwerthu unrhyw ran o'r data hwn i drydydd partion mewn unrhyw ffurf.





Old Hakin Road Industrial Estate, Merlins Bridge - EMP 040 00007





Map produced on: 19 October 2016 1:2,970

c. Crown copyright and database rights 2016 Ordnance Survey 100023344 EUL. You are permitted to use this data solely to enable you to respond to, or interact with, the organisation that provided you with the data. You are not permitted to copy, sub-licence, distribute or sell any of this data to third parties in any form. © Hawlfraint y Goron a hawliau cronfa ddata 2016 Arrowlog Ordnans 100023344 EUL. Rhoddir trwydded ddirymiadwy, aphyfyngedig a heb freinfadal ic hi i weld y ddat trwyddedig a d ddibenion anfasnachol am y cyfnod y mae ar gael gan Cyngor Sir Penfro Ni chewch gopio, is-drwyddedu, dosbarthu na gwerthu unrhyw ran o'r data hwn i drydydd partion mewn unrhyw ffurf.

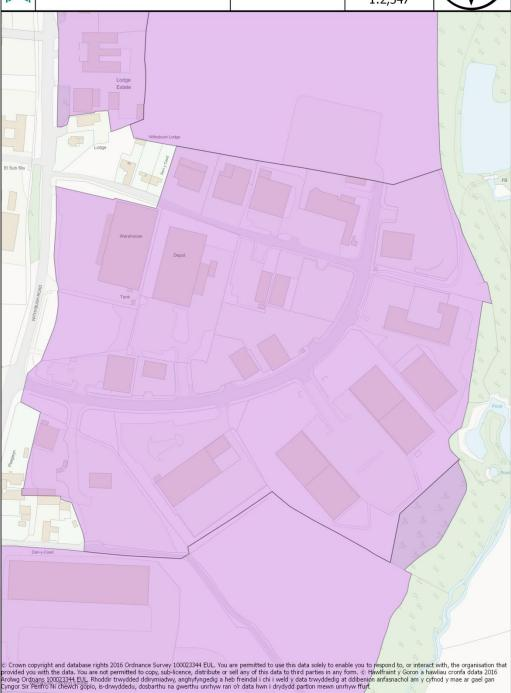


Map produced on: 19 October 2016

Withybush Industrial Estate - site 1 - EMP 040 00011

Scale (A4 Print) 1:2,347



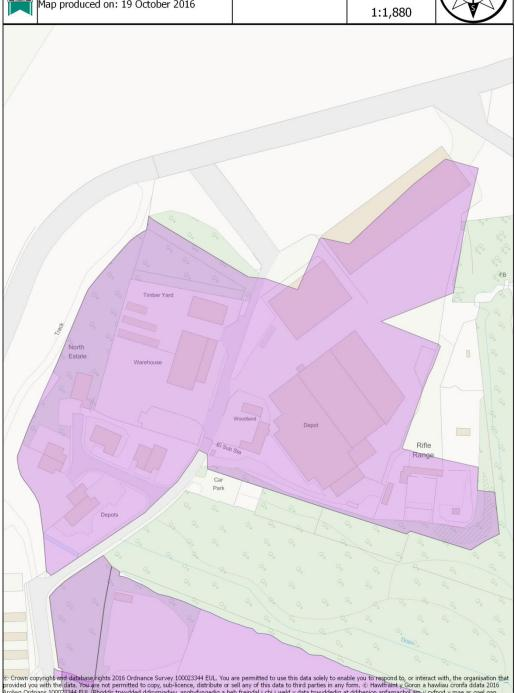




Withybush Industrial Estate - site 2 - EMP 040 00012

Scale (A4 Print) Map produced on: 19 October 2016

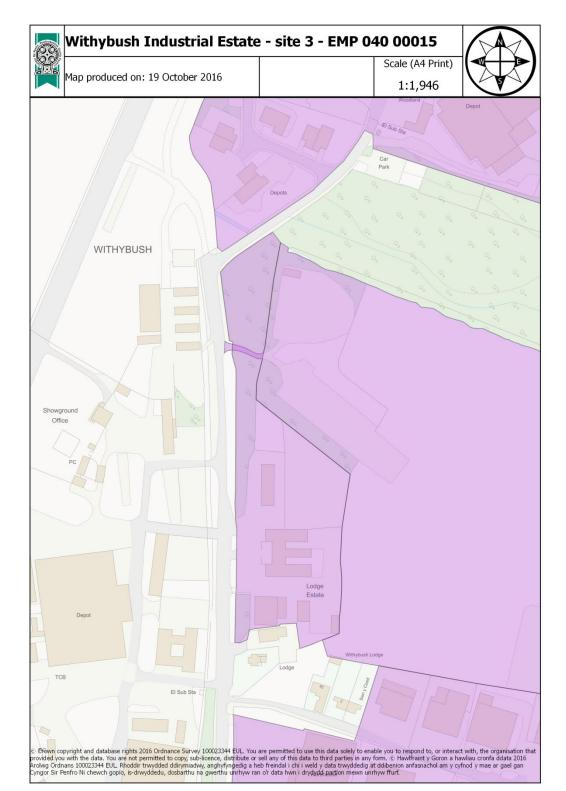




es Crown copyrights and database rights 2016 Ordnance Survey 100023344 EUL. You are permitted to use this data solely to enable you to respond to, or interact with, the organisation that provided you with the data. You are not permitted to copy, sub-licence, distribute or sell any of this data to third parties in any form. 6 Hawlfrährt coron a hawliau cronfa ddata 2016 Arrowlog Ordnan 100023344 EUL. (Rhoddir trwydded ddirymidwd, anghwfyngedig a heb friendal ic hi i weld y daat trwyddedig a d ddibenion anfasnachol am y cyfnod y mae ar gael gan Cyngor Sir Penfro Ni chewch gobio, is-drwyddedu, dosbarthu na gwerthu unrhyw ran o'r data hwn i drydydd partion mewn unrhyw ffurf.



| Merlins Bridge Creamery - E | | | |
|--|--|------------|--|
| Map produced on: 19 October 2016 | | (A4 Print) | |
| riap produced on: 19 october 2010 | 1: | 1,769 | |
| 020 020 | | | |
| 6, 6, 8, | | | |
| G G G G G G G G G G G G G G G G G G G | | | |
| 0, 0, 0, | | | |
| asins of) | | | |
| 0. 0. 0. | | | |
| | 42A555XX545XX545XX545XX545XX545XX545XX54 | 7777777 | rucconfills, |
| The state of the s | | | 7.7.° |
| FREEMENS WAY | | | |
| A4076 | | | 130 |
| | 6, 6, | | |
| Q. Q. Q. (4) | G _a G _a G _a | 6, | |
| 3 | | \ | |
| P. El Sub Sta | | | |
| Elsuvos | | | |
| NB WB | | | |
| Wo L | | | |
| Tks | | | |
| Tks | Tanks | | |
| PW | | 17222 | 12 Decker St. Middle St. Market |
| | Collaborate de de de la desta de de la desta de de la desta de la desta de de la desta dela dela dela dela dela dela dela del | A | and the transfer of the transf |
| Tks Fr Sub Sta | Contract of the Contract of th | | |
| El Sub Sla | 20 0 0 | | THE |
| dan da | 0 0 | | |
| | | | 1 |
| | Diamer Field | | |
| | .ynnefield | | / 4 |
| | | | |
| | sidential Home | | |
| Res | sidential Home | | |
| | Merlin's | | 40 |
| Res | Merlin's | | 40 |
| Res | sidential Home | | 60 |
| 21.7m | Merlin's | | 40 |
| 21.7m | Merlin's Bridge | | SC |





Withybush Industrial Estate - site 4 - EMP 040 00026

Scale (A4 Print) Map produced on: 19 October 2016





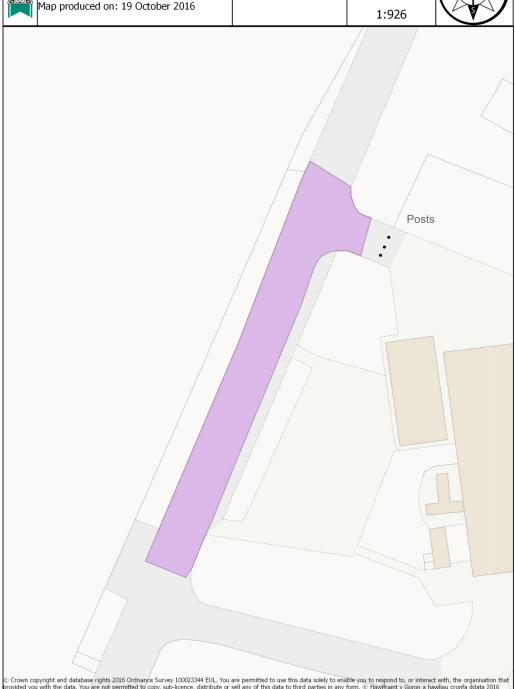
e. Crown copyright and database rights 2016 Ordnance Survey 100023344 EUL. You are permitted to use this data solely to enable you to respond to, or interact with, the organisation that provided you with the data. You are not permitted to copy, sub-licence, distribute or sell any of this data to third parties in any form. © Hawlfraint y Goron a hawliau cronfa ddata 2016 Arolwg Ordnans 100023344 EUL. Rhoddir trwydded ddirymiadwy, anghyfyngedig a heb freindal i chi i weld y data trwyddedig at ddibenion anfasnachol am y cyfnod y mae ar gael gan Cyngor Sir Penfro Ni chewch gopio, is-drwyddedu, dosbarthu na gwerthu unrhyw ran o'r data hwn i drydydd partion mewn unrhyw ffurf.



Withybush Industrial Estate - site 5 - EMP 040 00032

Scale (A4 Print) Map produced on: 19 October 2016 1:926





c. Crown copyright and database rights 2016 Ordnance Survey 100023344 EUL. You are permitted to use this data solely to enable you to respond to, or interact with, the organisation that provided you with the data. You are not permitted to copy, sub-licence, distribute or sell any of this data to third parties in any form. © Hawlfrainty Goron a hawliau cronfa ddata 2016 Arolwg Ordnans 100023344 EUL. Rhoddir trwydded ddirymiadwy, anglyfyngedig a heb freindal i chi i weld y ddat trwyddedig at ddibenion anfasnachol am. y cyfnod y mae ar gael gan Cyngor Sir Penfro Ni chewch gopio, is-drwyddedu, dosbarthu na gwerthu unrhyw ran o'r data hwn i drydydd partion mewn unrhyw ffurf.



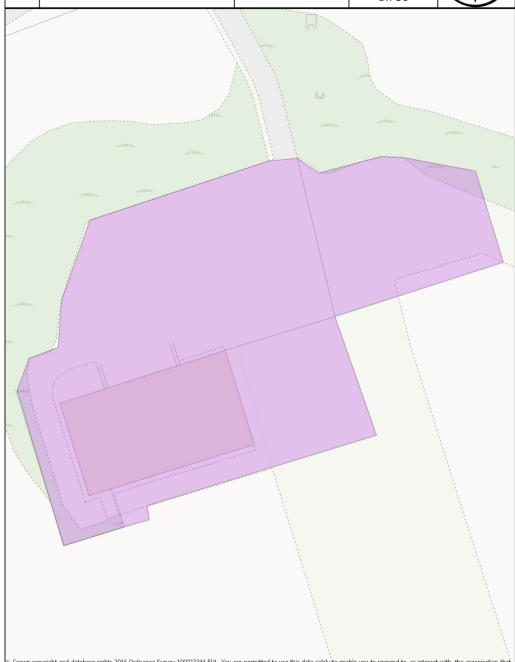
Hangar 5, Haverfordwest Airport - EMP 040 00033

Map produced on: 19 October 2016

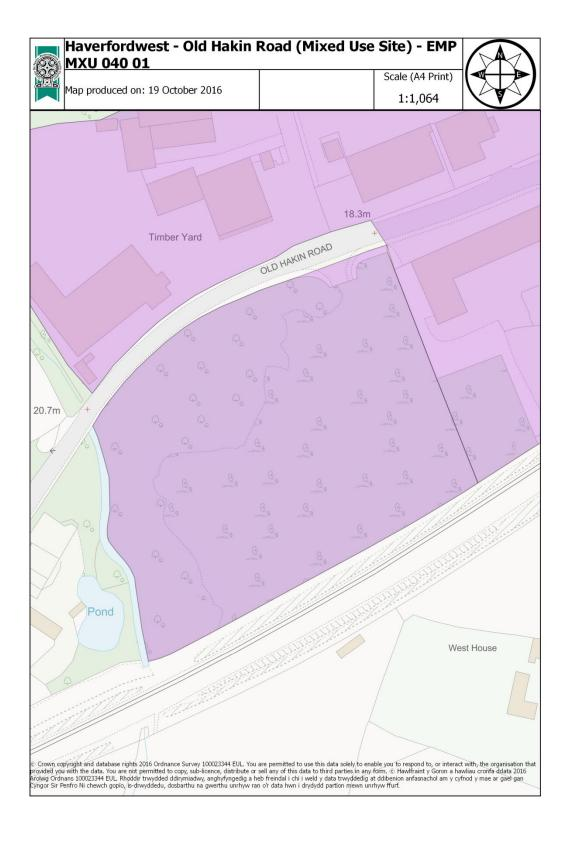
Scale (A4 Print)


1:758





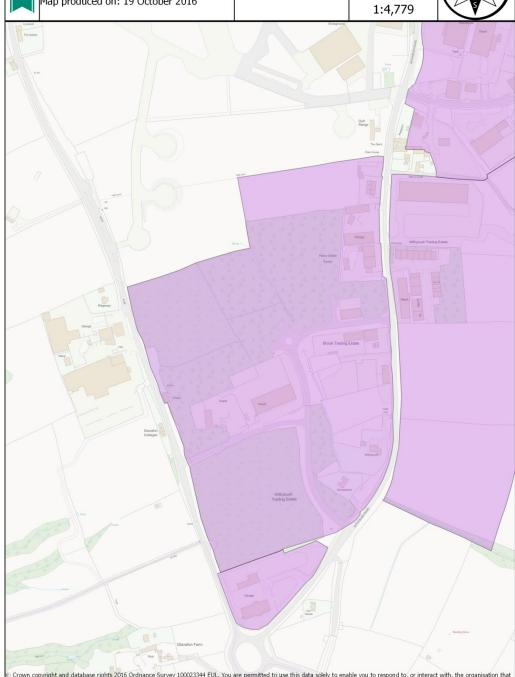
e. Crown copyright and database rights 2016 Ordnance Survey 100023344 EUL. You are permitted to use this data solely to enable you to respond to, or interact with, the organisation that provided you with the data. You are not permitted to copy, sub-licence, distribute or sell any of this data to third parties in any form. © Hawlfraint y Goron a hawliau cronfa ddata 2016 Arolwg Ordnans 100023344 EUL. Rhoddir trwydded ddirymiadwy, anglyfyngedig a heb freindal i chi i weld y data trwyddedig at ddibenion anfasnachol am y cyfnod y mae ar gael gan Cyngor Sir Penfro Ni chewch gopio, is-drwyddedu, dosbarthu na gwerthu unrhyw ran o'r data hwn i drydydd partion mewn unrhyw ffurf.







Scale (A4 Print)



c. Crown copyright and database rights 2016 Ordnance Survey 100023344 EUL. You are permitted to use this data solely to enable you to respond to, or interact with, the organisation that provided you with the data. You are not permitted to copy, sub-licence, distribute or sell any of this data to third parties in any form. © Hawlfraint y Goron a hawliau cronfa ddata 2016 Arolwg Ordnans 100023344 EUL. Rhoddir trwydded ddirymiadwy, anghrfyngedig a heb freindal i chi "weld y ddat trwyddedig at ddibenion anfasnachol am y cyfnod y mae ar gael gan Cyngor Sir Penfro Ni chewch gopio, is-drwyddedu, dosbarthu na gwerthu unrhyw ran o'r data hwn i drydydd partion mewn unrhyw ffurf.